A Cross-State Multi-Use Trail



to Span 162 Miles, 30 Communities, and Years of Hoosier History

NRHT, Inc (www.nrht.org) February/March 2019 Incorporated 2004 1 of 28

National Road Heritage Trail

- Benefits of bicycle/pedestrian trails
- Why the cross-state NRHT
- Why a coordinated effort
- Current status of the NRHT initiative
- Summary of local bicycle/pedestrian trails
- Henry County & Knightstown details



Benefits of Trails

- Strengthen local economies
- Provide residents with a low cost local transportation alternative
- Improve community livability by creating public open space
- Encourage physical fitness
 & healthy lifestyle
- Highlight & preserve culturally & historically valuable areas



How important is non-motorized transportation? Here's an example.



"Hovenring" suspended bicycle roundabout in Netherlands (twistedsifter.com 1-30-14) February/March 2019

Why the Cross-State National Road Heritage Trail?

- Inspired by benefits of long distance bike/ped multi-use trails in other states.
- Historic National Road corridor ideal context for tourism at the intimate pace of trail travel.



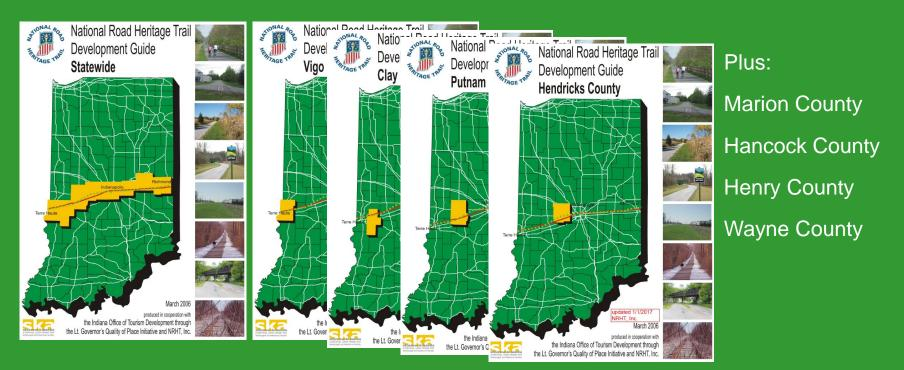
- 5 local trails were already in place.
- Would serve communities every 3-5 miles
- High visibility route & name that are easy to market for tourism

Why a Coordinated Effort?

- Encourage communities to connect.
- Continuous system of bicycle/pedestrian trails magnifies the value of and draws more funding for the individual trails.
- Some route options are at risk to other development only because the potential for a trail is not obvious locally.
- Perfect match for Indiana National Road Assoc. goals to strengthen preservation, awareness, and tourism of the corridor.

Why a Coordinated Effort?

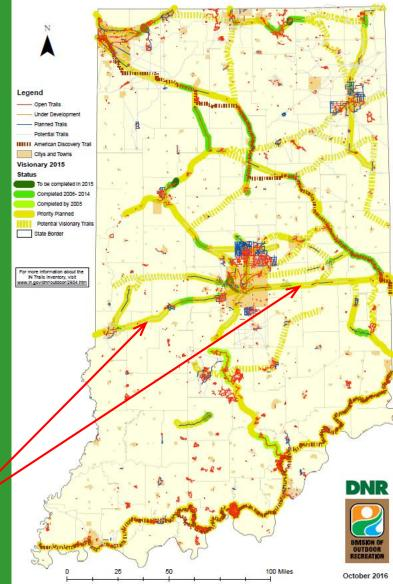
- In 2005-06, an Indiana Office of Tourism Development grant & local matches funded \$100,000 NRHT Development Guide.
 - March 2006: Statewide & 8 county volumes published.
 - 2017: NRHT, Inc. updated county volumes.



Why a Coordinated Effort?

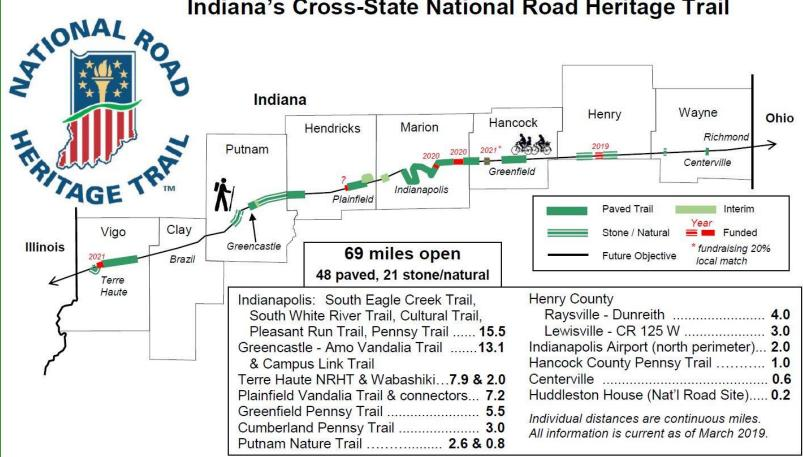
- In July 2006, 1st Indiana statewide trails plan, "Hoosiers on the Move", designated cross-state NRHT as 1 of 6 primary "Visionary Trails".
- 2016 update reaffirmed NRHT as "Priority Planned".

Indiana Trails 2016



Cross-State National Road Heritage Trail Status Open Bike/Ped Trails

Indiana's Cross-State National Road Heritage Trail

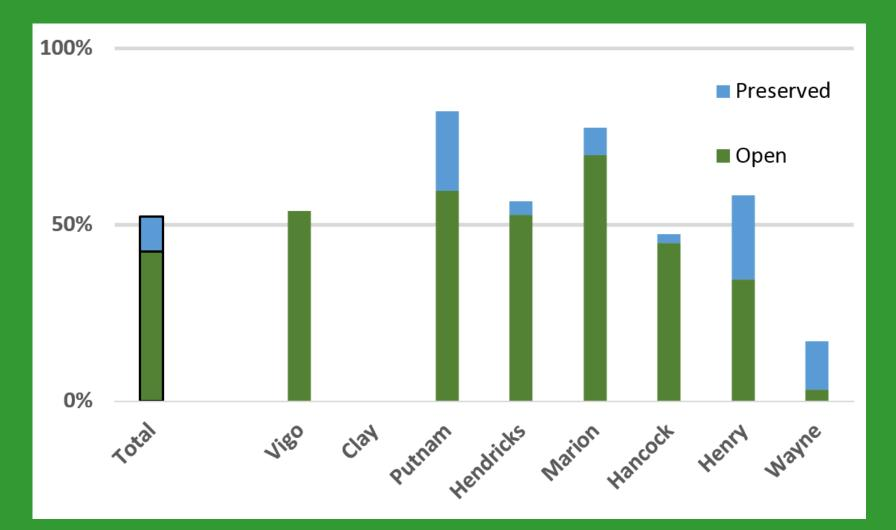


Near Term Development

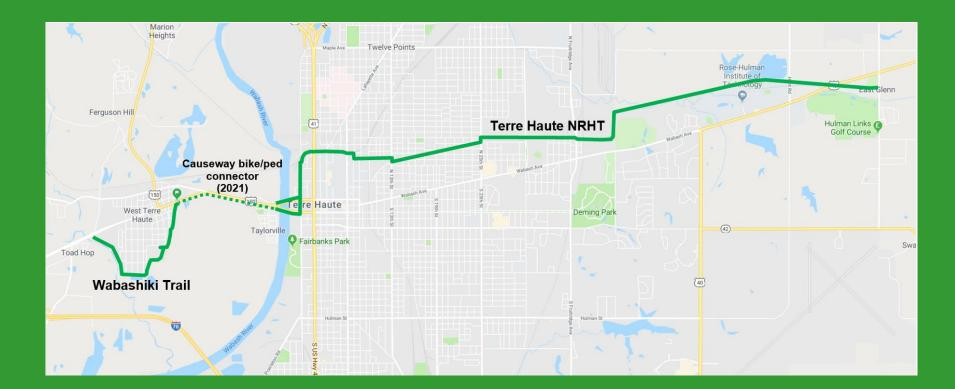
Vigo County US 150 causeway – 1.5 miles Plainfield west Vandalia Trail – 0.5 miles Indy Pennsy Trail – 3.5 miles February/March 2019

Hancock County Pennsy Trail - 1 mile Henry County, Dunreith – 1.3 miles

Cross-State National Road Heritage Trail Status % Open & Preserved by County



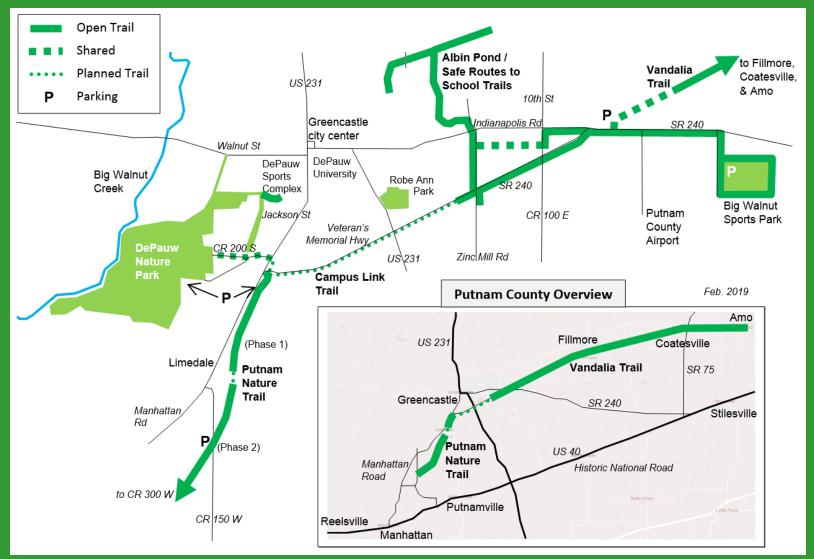
Cross-State National Road Heritage Trail Vigo County



Cross-State National Road Heritage Trail Vigo County



Cross-State National Road Heritage Trail Putnam County



Cross-State National Road Heritage Trail Putnam County



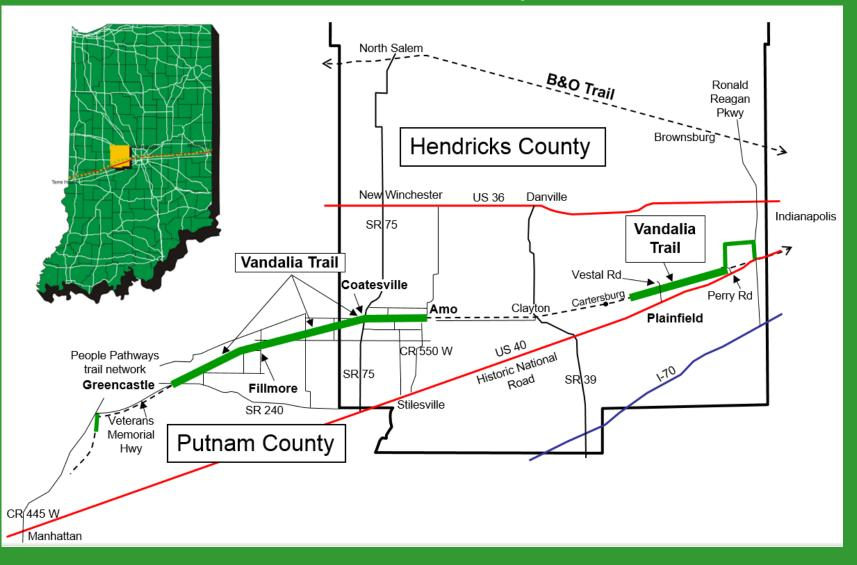


People Pathways Vandalia Trail & Putnam Nature Trail















Vandalia Trail across Plainfield







Plainfield Vandalia Trail

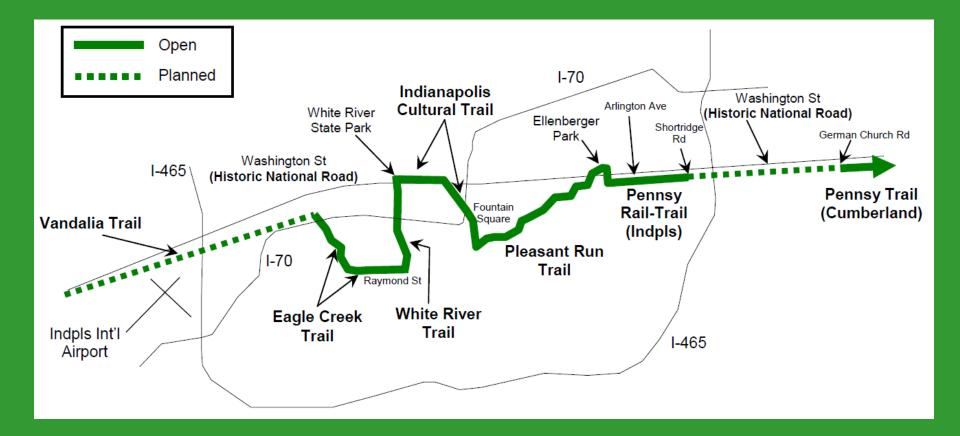




February/March 2019

18 of 28

Cross-State National Road Heritage Trail Marion County



Cross-State National Road Heritage Trail Marion County



old Washington St bridge White River State Park



south Eagle Creek Trail





20 of 28

Cross-State National Road Heritage Trail Marion County



Indianapolis Cultural Trail – Washington St.

Fountain Square- Pleasant Run Trail connector



Indianapolis Cultural Trail – Fountain Square

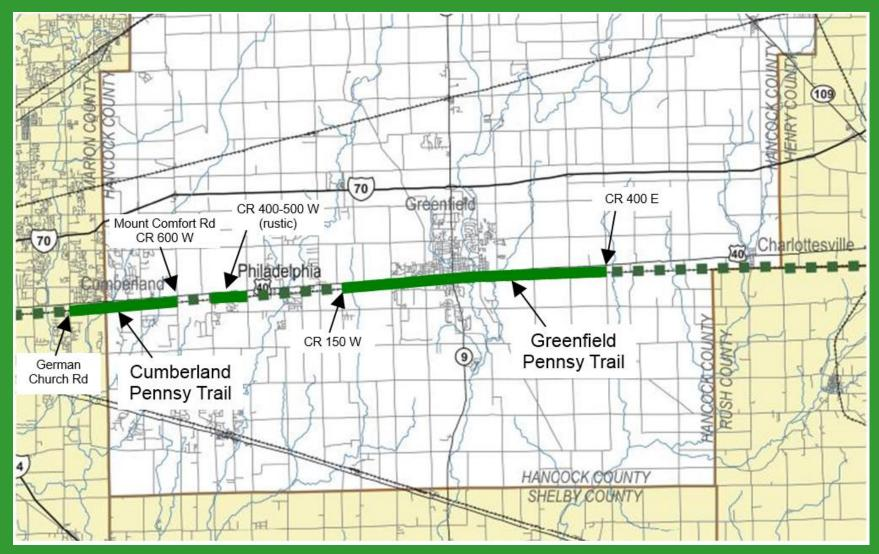


February/March 2019



National Road Heritage Trail

Cross-State National Road Heritage Trail Marion & Hancock Counties



Cross-State National Road Heritage Trail Marion & Hancock Counties





Cumberland Pennsy Trail





Greenfield Pennsy Trail





Healthy Communities of Henry County NRHT



<u>Open (7.0 miles)</u> Raysville-Dunreith: 4.0 mi Lewisville: 3.0 mi

Owned (4.5 miles)

west of Knightstown: 0.4 mi west side of Knightstown: 0.5 mi east side of Washington St. in Knightstown: 0.05 mi west Dunreith: 0.4 mi east Dunreith: 1.3 mi east Lewisville: 0.3 mi Straughn: 0.1 mi east of Straughn: 0.7 mi Wayne Co. line: 0.8 mi

Cross-State National Road Heritage Trail Henry & Wayne Counties



Henry County NRHT







National Road Heritage Trail & Other Current Assets Knightstown Area



NRHT as Part of Proposed Henry/Rush County Network Healthy Communities of Henry County

Elements of Knightstown, Carthage, & Henry County Comprehensive Plans

