#### A Cross-State Multi-Use Trail



Indianapolis Vandalia Trail details added

to Span 160 Miles, 30 Communities, and Years of Hoosier History

### **National Road Heritage Trail**

- Benefits of bicycle/pedestrian trails
- Why the cross-state NRHT
- Current status of the NRHT initiative
- Vandalia Trail as a key part of NRHT



#### **Benefits of Trails**

- Strengthen local economies
- Provide residents with a low cost local transportation alternative
- Improve community livability by creating
  - public open space
- Encourage physical fitness
   & healthy lifestyle
- Highlight & preserve culturally & historically valuable areas

# How important is non-motorized transportation? Here's an example.



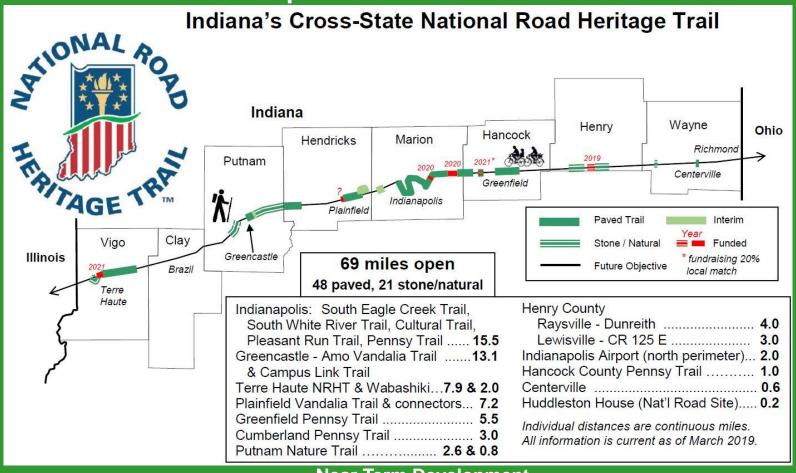
"Hovenring" suspended bicycle roundabout in Netherlands (twistedsifter.com 1-30-14)
February 2019

# Why the Cross-State National Road Heritage Trail?

- Inspired by benefits of long distance bike/ped multi-use trails in other states.
- Historic National Road corridor ideal context for tourism at the intimate pace of trail travel.
- 5 local trails were already in place.
- Would serve communities every 3-5 miles
- High visibility route & name that are easy to market for tourism

February 2019 5 of 10

### Cross-State National Road Heritage Trail Status Open Bike/Ped Trails

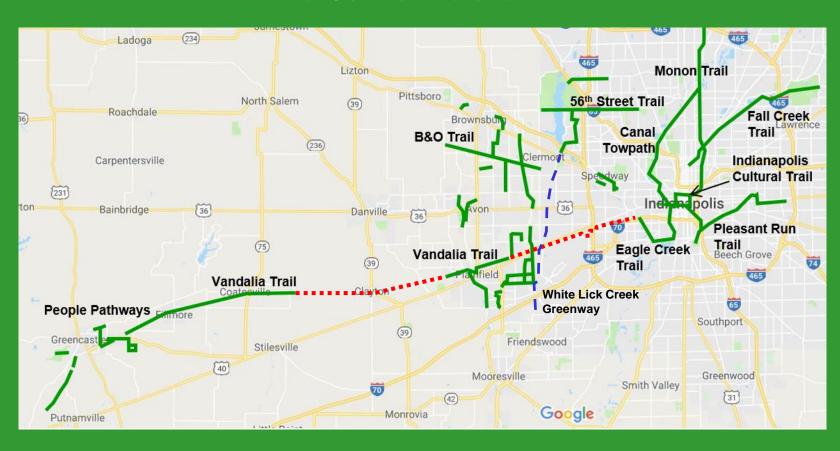


#### Near Term Development

Henry County NRHT – 1 mile Indy Pleasant Run Trail upgrades – 1.1 miles Indy Pennsy Trail – 1-2 miles Hancock County Pennsy Trail – 1 mile Plainfield Vandalia Trail – 0.5 miles Vigo County US 150 causeway – 1.2 miles

#### **Cross-State National Road Heritage Trail**

### Vandalia Trail, White Lick Creek Greenway & Central Indiana



February 2019 7 of 10

## Cross-State National Road Heritage Trail Putnam County



People Pathways



Vandalia Trail



**Putnam Nature Trail** 



February 2019 8 of 10

# Cross-State National Road Heritage Trail Hendricks County







# Cross-State National Road Heritage Trail Hendricks County



Plainfield Vandalia Trail







February 2019 10 of 10

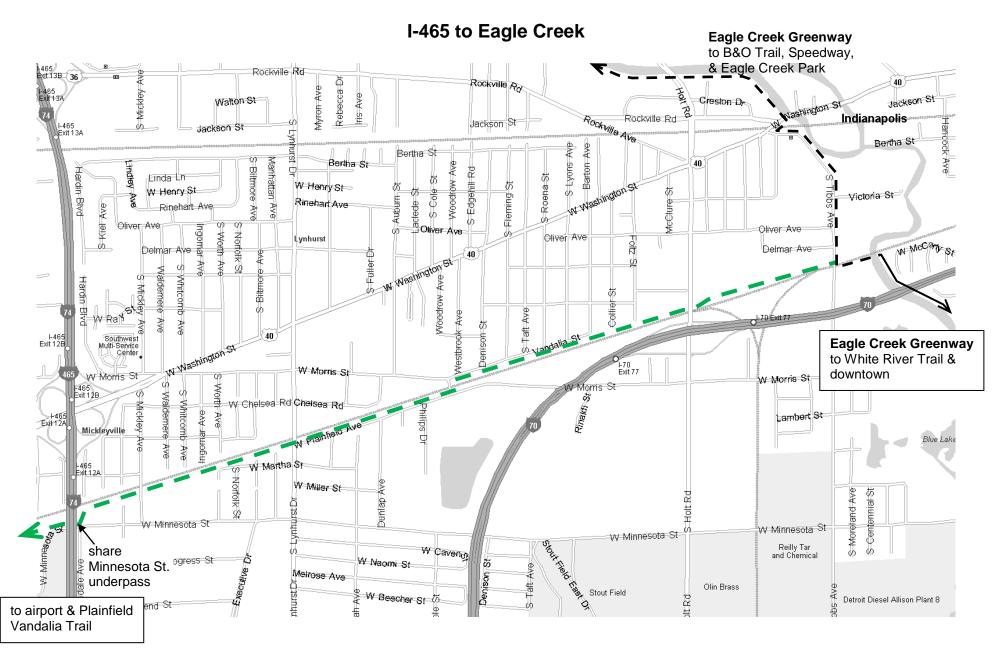
#### Vandalia Trail / National Road Heritage Trail – Marion County



White Lick Creek Greenway

North to Jameson Camp & Cloverleaf Conservation Area South to central & south Plainfield & Mooresville

#### Vandalia Trail / National Road Heritage Trail – Marion County



# Concepts for Vandalia Trail & White Lick Creek Greenway Marion / Hendricks County Line

